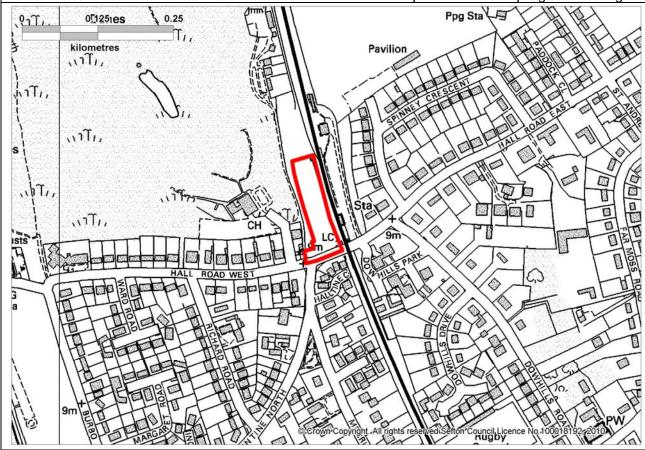
Parcel Number:	S066
Location Description:	Hall Road sidings
Ward:	Blundellsands
Parish:	N/A
Size (ha):	0.68

The parcel comprises rail sidings next to Hall Road Rail Station. It abuts the built-up area of Crosby. Hall Road West, the rail line and West Lancs Golf Course form the boundary of the parcel. Different in character to the adjacent parcel (S067) which is a Golf Course.

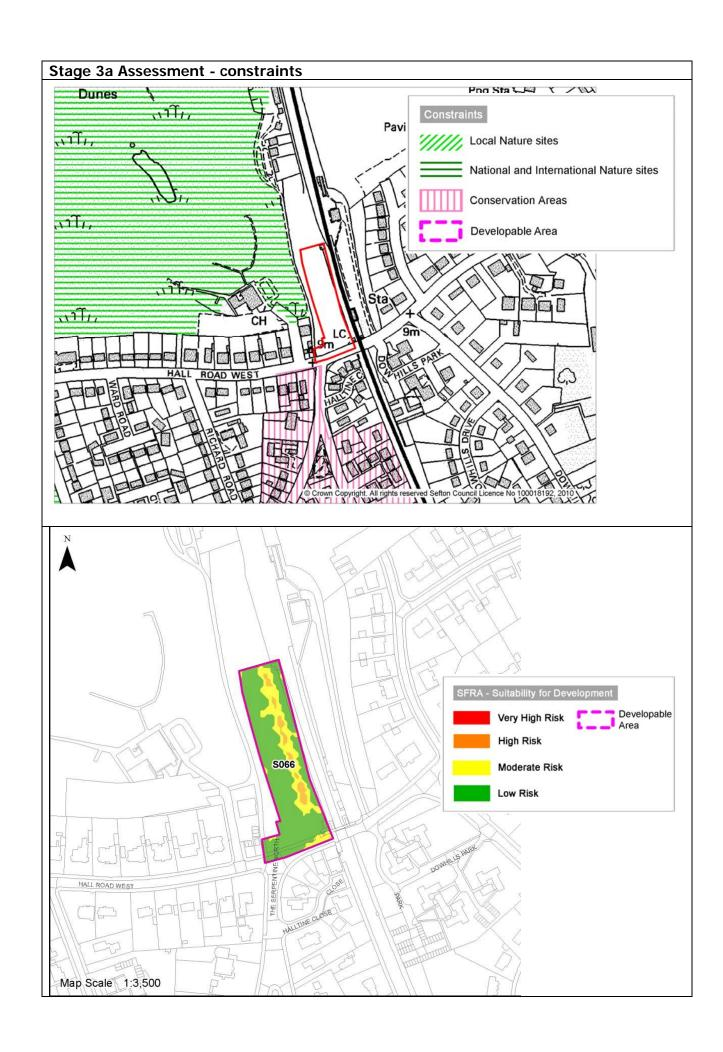
# Is the parcel fully developed?

Yes **□ No** 

If Yes the parcel does not progress to Stage 2



Stage 2 Assessment – National Planning Policy Framework paragraph 80: Green Belt
Purposes
Purpose One
Well Contained ☐ Partially Contained ☐ Not Contained ☐
Purpose Two
Essential Gap ☐ Essential Gap (part) ☐ Narrow Gap ☑ Wide Gap ☐ Not applicable ☐
Purpose Three
Countryside Use ☐ Non Countryside Use ☑ Mixed ☐
Purpose Four
Setting □ Part Setting □ No Setting ☑
Is the parcel removed from the study following the stage 2 assessment?
Yes □ <b>No</b> ☑



Although the parcel does not contain any land that is not in Flood Zone 1, it does contain that have a moderate and high risk of flooding. It is the former site of railway enginemay be contaminated as a result of this former use. Development of the site would take account of over-looking from the adjacent Hall Road Station and would need to provision for some station parking which limits its suitability for built development.	e sheds, so also need to
Is the parcel removed from the study following the stage 3a assessment?	
	Yes 🗆 No 🗹
	103 2 110 2
Stage 3b Assessment - accessibility	
otago oz 7.55055.mont autocssizinty	
Is the parcel adjacent to or contain a primary route network road?	
is the parcel adjacent to or contain a primary route network road:	Vac D Na 🗖
	Yes <b>□ No </b>
Is the parcel within 800m of a rail station?	
	Yes ☑ No 🗆
Is the parcel within 400m of a frequent bus route?	
	Yes 🗆 No 🗹
Is the parcel adjacent to or contain a cycle route or public right of way?	
13 the parcel adjacent to or contain a cycle route of public right of way:	Voc □ No □
	Yes <b>□ No </b>
Is the parcel within 5km of an employment area?	<b>_</b>
	Yes ☑ No □
Is the parcel within 600m of a primary school?	
	Yes 🗆 No 🗹
Is the parcel within 1km of a GP/Health Centre?	
The time parties in the condition of the condition	Yes <b>□ No </b>
Is the parcel within 800m of a local centre?	103 2 110 2
is the parcer within 600m or a local centre?	\/ □ N- □
	Yes □ No ☑
Is the parcel within 800m of a leisure centre?	
	Yes <b>□ No </b>
Is the parcel within 1km of an accessibility open space?	
	Yes ☑ No 🗆
Stage 4 Assessment	
Gross developable area (ha): 1.1	
Preferred main use: Housing	
Notional capacity: 14	
Settlement to which capacity allocated: Crosby	
Conclusion:	
This is a horse of the desired and the second and t	
This is a brownfield site previously occupied by railway engine sheds. The	
width of the site and the constraints present may limit its suitability for he	
developed, part of the site would be required for additional station parkin	g.

Parcel Number:	S067
Location Description:	Land west of railway between Hightown
_	& Crosby
Ward:	Blundellsands
Parish:	N/A
Size (ha):	74.89

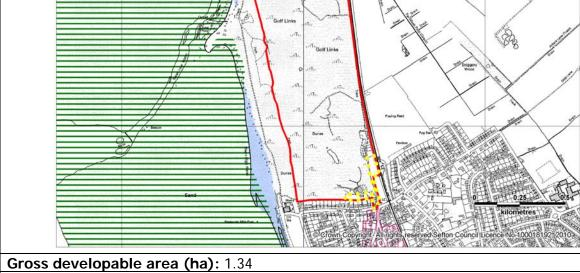
The parcel comprises the West Lancashire Golf Course. The rail line, properties to the rear of Hall Road and the sand dune area form the boundary of this parcel.

# Is the parcel fully developed?

Yes **□ No** If Yes the parcel does not progress to Stage 2 Golf Links , Tr, ωTι. <sup>ເນT</sup>′′Golf Links wiTr. O wiTe, ,1T/, ,Tre 0.5 0.25 kilometres

Stage 2 Assessment – National Planning Policy Framework paragraph 80: Green Belt Purposes	
Purpose One	
Well Contained □ Partially Contained ☑ Not Contained □	
Purpose Two	
Essential Gap	
Purpose Three Countryside Use ☑ Mixed □	
Purpose Four	
Setting □ Part Setting □ No Setting ☑	
Is the parcel removed from the study following the stage 2 assessment?	
Yes <b>□ No </b> ✓	
Stage 3a Assessment - constraints	
Contain Contai	
Constraints	
Local Nature sites	
National and International Nature sites	
Conservation Areas	
Golf-Links Flood Zone 3a	
Agricultural land Classifications  Grade 1	
Grade 2 Grade 3	
Parky feat	
The state of the s	
Sano	
WILLIAM TO THE REAL PROPERTY OF THE PROPERTY O	
© Crown Copyright, All rights reserved Setton Council Licence No 100018192, 2010	
THE RESERVE AS A STATE OF THE PARTY OF THE P	
Most of the parcel is designated as a Site of Local Biological Interest.	
Is the parcel removed from the study following the stage 3a assessment?	
Yes □ No ☑	
Stage 3b Assessment - accessibility	
Is the parcel adjacent to or contain a primary route network road?	
Yes □ No ☑	
Is the parcel within 800m of a rail station?	
Yes ☑ No □	
Is the parcel within 400m of a frequent bus route?	
Yes □ No ☑	
Is the parcel adjacent to or contain a cycle route or public right of way?	
Yes <b>□ No </b> ✓	

Is the parcel within 5km of an employment area?	
•	Yes ☑ No □
Is the parcel within 600m of a primary school?	
	Yes ☐ No Ø
Is the parcel within 1km of a GP/Health Centre?	
	Yes ☐ No Ø
Is the parcel within 800m of a local centre?	
	Yes ☐ No Ø
Is the parcel within 800m of a leisure centre?	
	Yes ☐ No ☑
Is the parcel within 1km of an accessibility open space?	v <b>5</b> 00 0
	Yes ☑ No □
Charry A Association and	
Stage 4 Assessment	- XX
Constant of the constant of th	No.



Net developable area (ha): 1.21
Preferred main use: Housing

Notional capacity: 36

Settlement to which capacity allocated: Crosby

# **Conclusion:**

Development should not extend beyond the northern most edge of Spinney Crescent (to the east of the railway) in order to maintain the gap between Crosby and Hightown. Because the area north of Crosby is not protected by coastal defence measures, development is likely to be confined to area adjacent to railway and clubhouse, so as not to prejudice use of majority of the site as a golf links.

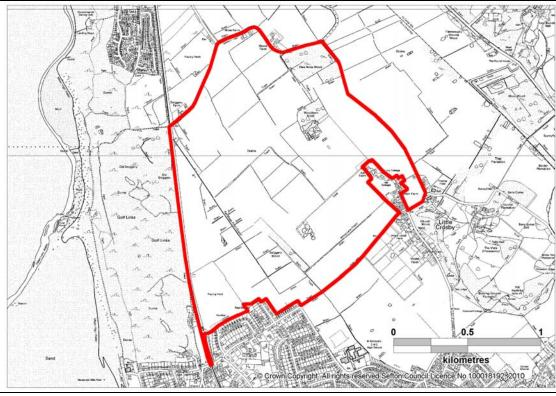
Parcel Number:	S069
Location Description:	Land north of Crosby, west of railway
	and east of Moss Lane
	(parcel excludes any of Little Crosby)
Ward:	Blundellsands and Manor
Parish:	N/A
Size (ha):	226.7
<u> </u>	

Large parcel comprises open agricultural land to the north of Crosby. The railway line, Gorsey Lane, the B5913, and Dibb Lane and the north end of Blundellsands form the boundary of the parcel. It has been separated from neighbouring parcels (S058, S068 and S071) in a similar land use in order to create manageable sized parcels for further analysis.

# Is the parcel fully developed?

Yes 🗆 No 🗹

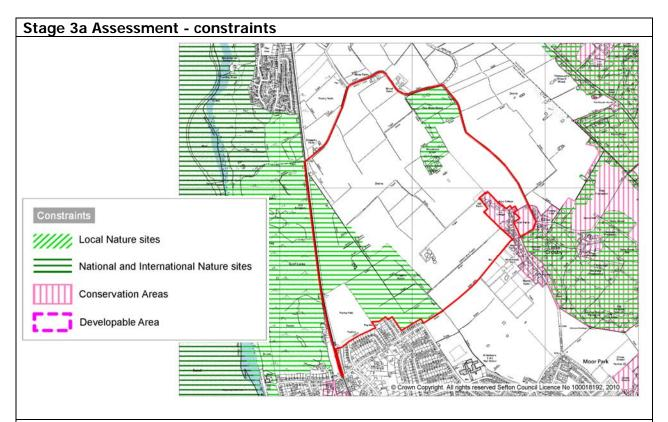
If Yes the parcel does not progress to Stage 2



# Stage 2 Assessment – National Planning Policy Framework paragraph 80: Green Belt Purposes Purpose One Well Contained □ Partially Contained ☑ Not Contained □ Purpose Two Essential Gap □ Essential Gap (part) ☑ Narrow Gap □ Wide Gap □ Not applicable □ Purpose Three Countryside Use ☑ Non Countryside Use □ Mixed □ Purpose Four Setting □ Part Setting ☑ No Setting □

Is the parcel removed from the study following the stage 2 assessment?

Yes **□ No** 



The north and east of the parcel is covered by 'best and most versatile' agricultural land. Parts of the west of the parcel as designated as Sites of Local Biological Interest. The whole of the parcel is regularly used as winter feeding by pink-footed geese, a protected species.

Is the parcel removed from the study following the stage 3a assessment?

Yes⊠ No□

Stage 4 Assessment: N/A

# **Conclusion:**

The site is not suitable for development as it is a wintering feeding area for pinkfooted geese.

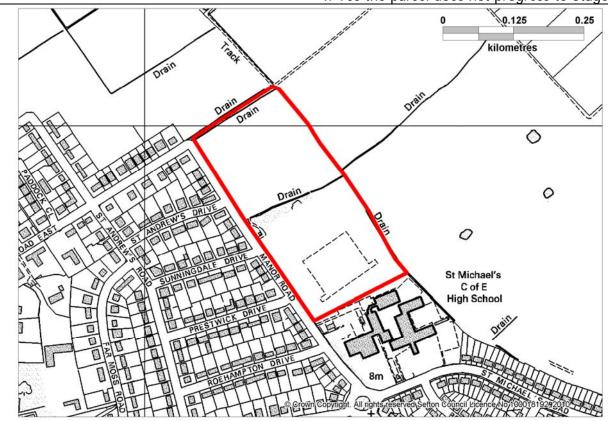
S070
St Michael's C of E High School playing
fields, Manor Road, Crosby
Blundellsands
N/A
7.41

Parcel comprises playing fields associated with school. It abuts the built-up area of Crosby along its west edge. Dibb Lane, Manor Road, St Michael's School and agricultural land to the east form the boundary of the parcel. Different in character from the neighbouring parcels (S069 and S071), which are uncultivated land.

# Is the parcel fully developed?

Yes ☐ No 🗹

If Yes the parcel does not progress to Stage 2

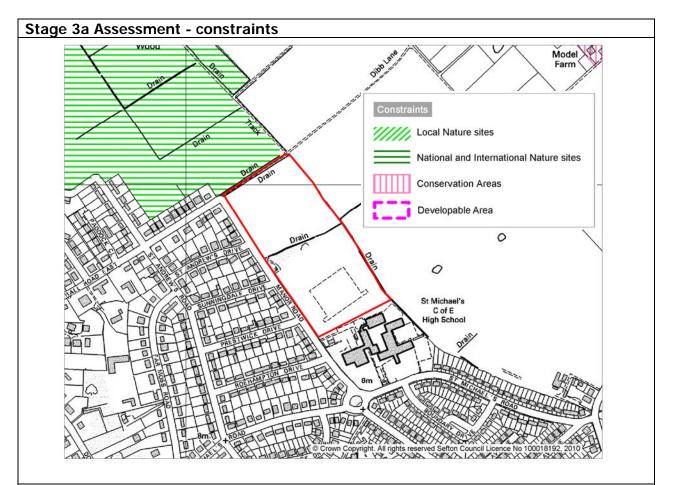


Stage 2 Assessment – National Planning Policy Framework paragraph 80: Green Belt Purposes

Belt Purposes
Purpose One
Well Contained ☐ Partially Contained ☐ Not Contained ☐
Purpose Two
Essential Gap ☐ Essential Gap (part) ☑ Narrow Gap ☐ Wide Gap ☐ Not applicable ☐
Purpose Three
Countryside Use ☑ Non Countryside Use ☐ Mixed ☐
Purpose Four
Setting □ Part Setting □ No Setting ☑

Is the parcel removed from the study following the stage 2 assessment?

Yes **□ No** 



The southern part of the parcel contains school playing fields. The whole of the area is a winter feeding area of pink-footed geese, a protected species.

Is the parcel removed from the study following the stage 3a assessment?

Yes ☑ No□

Stage 4 Assessment: N/A

## **Conclusion:**

Whilst the school playing field is expected to remain in its current use, the whole area is unsuitable for development as it comprises the winter feeding area of pink-footed geese, a protected species.

Parcel Number:	S071
Location Description:	Land between St Michaels High School
_	and Little Crosby
Ward:	Manor
Parish:	N/A
Size (ha):	56.44

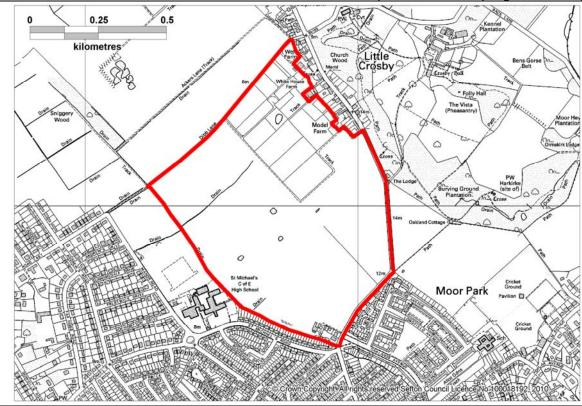
Parcel comprises agricultural land between Crosby and Little Crosby. It abuts the built-up areas of Crosby and Little Crosby Village. Dibbs Lane, Little Crosby Village, Little Crosby Road and the north end of Crosby form the boundary of the parcel. Separate from neighbouring parcels (S069 and S073) to ensure manageable sized parcels.

# Is the parcel fully developed?

Yes **□ No** 

Yes **□ No** 

If Yes the parcel does not progress to Stage 2



Stage 2 Assessment – National Planning Policy Framework paragraph 80: Green Belt Purposes

Purpose One

Well Contained □ Partially Contained ☑ Not Contained □

Purpose Two

Essential Gap □ Essential Gap (part) ☑ Narrow Gap □ Wide Gap □ Not applicable □

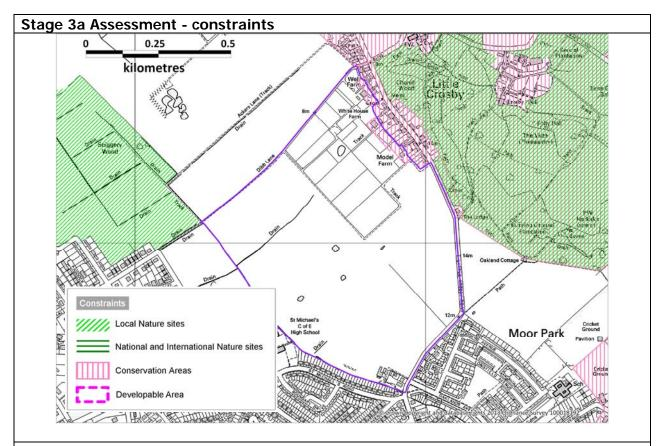
Purpose Three

Countryside Use ☑ Non Countryside Use □ Mixed □

Purpose Four

Setting □ Part Setting ☑ No Setting □

Is the parcel removed from the study following the stage 2 assessment?



The east of the parcel is covered by 'best and most versatile' agricultural land and a small part of the parcel is within the Little Crosby Conservation Area. The area is an important regular feeding area for pink-footed geese, a protected species.

Is the parcel removed from the study following the stage 3a assessment?

Yes ☑ No□

Stage 4 Assessment: N/A

# Conclusion:

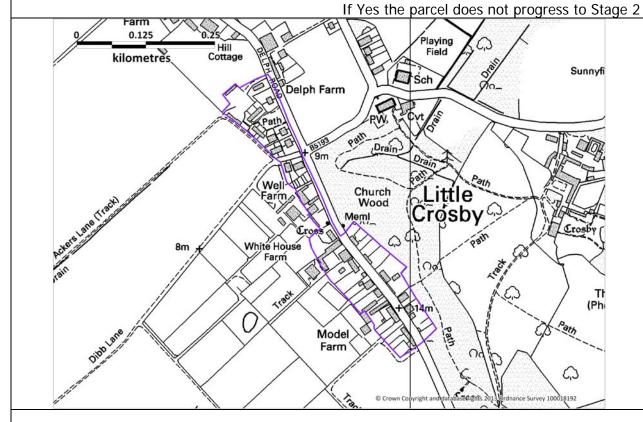
Development should not be permitted in this area, which is an important regular feeding area for pink-footed geese, a protected species.

Parcel Number:	S072
Location Description:	Little Crosby Village
Ward:	Manor
Parish:	N/A
Size (ha):	7.62

The parcel comprises Little Crosby Village and adjacent built development. Borders defined by the built-up area.

# Is the parcel fully developed?

Yes 🗹 No 🖵



# Stage 2 Assessment – National Planning Policy Framework paragraph 80: Green Belt Purposes

N/A

**Stage 3a Assessment - constraints** 

N/A

Stage 3b Assessment - accessibility

N/A

Stage 4 Assessment

N/A

Conclusion:

The parcel was discarded at Stage 1 as it is already fully developed.

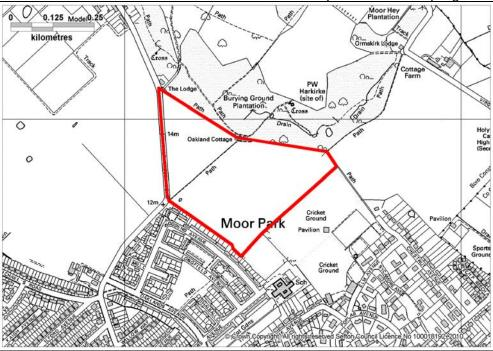
S073
Land between Little Crosby & Moor Park
Manor
N/A
12.91

Parcel comprises agricultural land between Crosby and Crosby Hall. It abuts the built-up area of Crosby on its south edge. Little Crosby Road, Crosby Hall Grounds and the sports grounds off Woodend Avenue form the boundary of the parcel.

# Is the parcel fully developed?

Yes **□ No** 

If Yes the parcel does not progress to Stage 2



Stage 2 Assessment - National Flamming Folloy Framework paragraph 60. Green
Belt Purposes
Purpose One
Well Contained ☐ Partially Contained ☐ Not Contained ☐
Purpose Two
Essential Gap ☑ Essential Gap (part) ☐ Narrow Gap ☐ Wide Gap ☐ Not applicable ☐
Purpose Three
Countryside Use ☑ Non Countryside Use ☐ Mixed ☐
Purpose Four
Setting ☑ Part Setting □ No Setting □
Is the parcel removed from the study following the stage 2 assessment?
Yes ☑ No □
Conclusion:

The parcel was discarded at Stage 2 as it forms part of the Essential Gap between Crosby and Little Crosby Village.

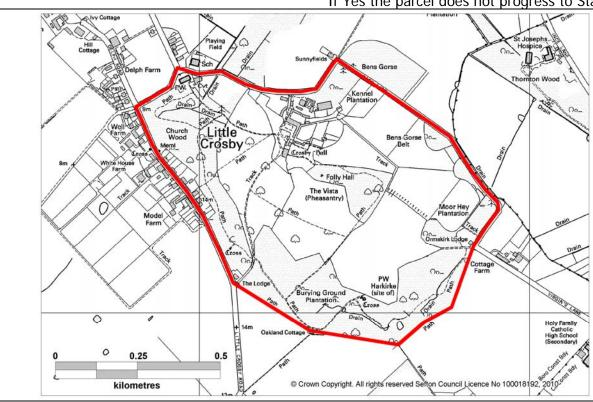
Parcel Number:	S074
Location Description:	Little Crosby Hall
Ward:	Manor
Parish:	N/A
Size (ha):	59.69

Parcel comprises Little Crosby Hall and grounds.

# Is the parcel fully developed?

Yes ☐ No 🗹

If Yes the parcel does not progress to Stage 2



Stage 2 Assessment – National Planning Policy Framework paragraph 80: Green Belt Purposes

Beit Purposes
Purpose One
Well Contained ☑ Partially Contained ☐ Not Contained ☐
Purpose Two
Essential Gap ☑ Essential Gap (part) ☐ Narrow Gap ☐ Wide Gap ☐ Not applicable ☐
Purpose Three
Countryside Use ☑ Non Countryside Use ☐ Mixed ☐
Purpose Four
Setting ☑ Part Setting ☐ No Setting ☐
Is the parcel removed from the study following the stage 2 assessment?

# To the pareer removed in our the estady removing the estage 2 accessing in

Yes ☑ No □

# Conclusion:

The parcel was discarded at Stage 2 as it forms part of an Essential Gap between Ince Blundell and Crosby.

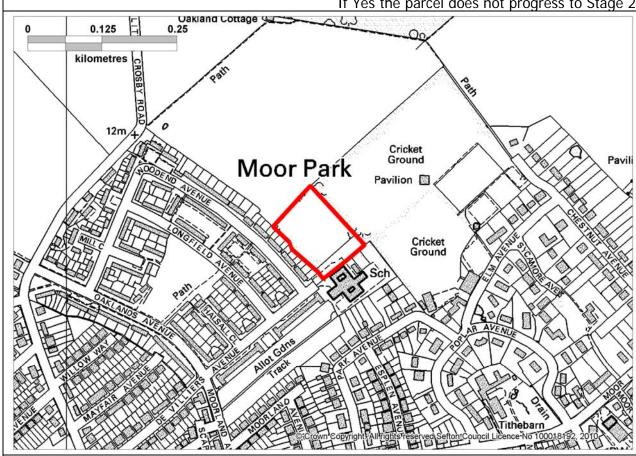
Parcel Number:	S075
Location Description:	Crosby High School playing fields
Ward:	Manor
Parish:	N/A
Size (ha):	1.16

Parcel comprises enclosed playing pitches off Woodend Avenue next to Crosby High School.

# Is the parcel fully developed?

Yes **□ No** 

If Yes the parcel does not progress to Stage 2

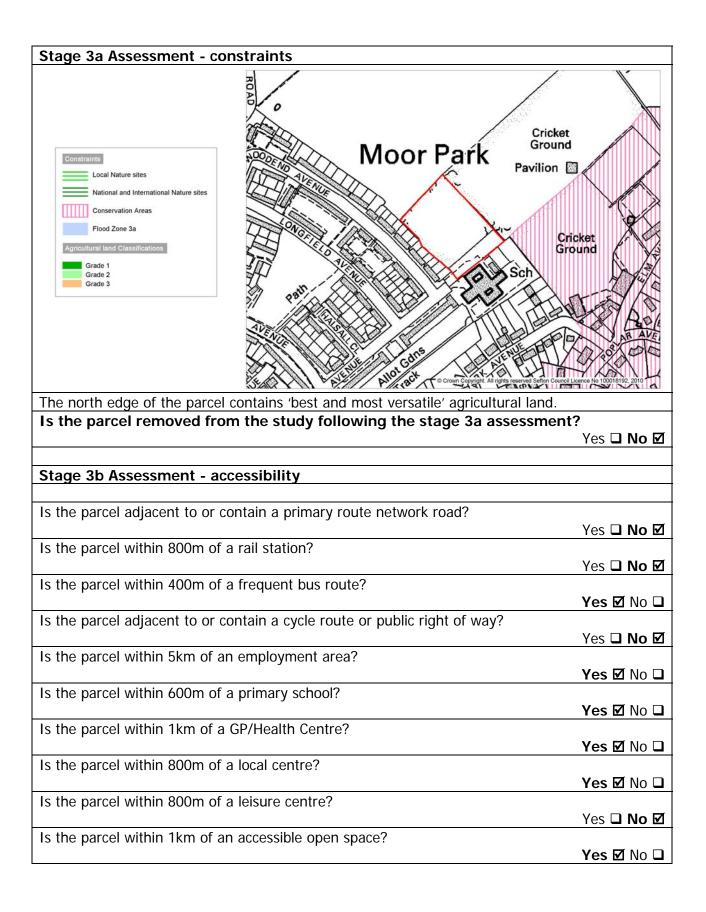


Stage 2 Assessment - National Planning Policy Framework paragraph 80: Green Belt

Purposes
Purpose One
Well Contained ☐ Partially Contained ☐ Not Contained ☐
Purpose Two
Essential Gap 🗆 Essential Gap (part) 🗹 Narrow Gap 🗅 Wide Gap 🗅 Not applicable 🗅
Purpose Three
Countryside Use ☑ Non Countryside Use ☐ Mixed ☐
Purpose Four
Setting □ Part Setting □ No Setting ☑
Is the percel removed from the study following the stage 2 accessment?

Is the parcel removed from the study following the stage 2 assessment?

Yes **☐ No ☑** 



# **Stage 4 Assessment**

# Gross developable area (ha):

1.16

# Preferred main use:

Likely to be retained in current use as playing fields. Area is an important winter feeding ground for protected bird species.

# Notional capacity:

n

# Settlement to which capacity allocated:

N/A

# **Conclusion:**

As the site is likely to remain in its current use, the deliverable capacity is not likely to be realised.

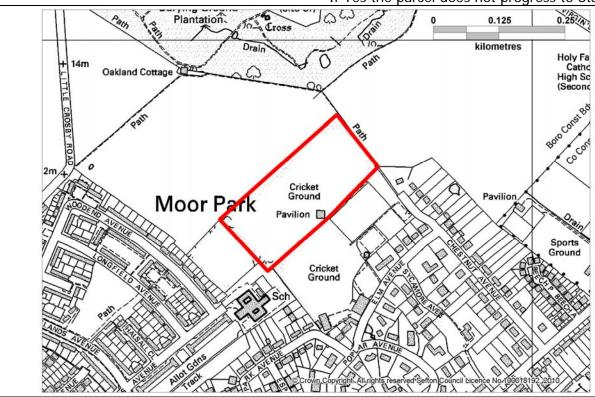
Parcel Number:	S076
Location Description:	Northern Cricket Club, Moor Lane,
	Crosby
Ward:	Manor
Parish:	N/A
Size (ha):	3.88
Stage 1 Assessment - identification	tion of narcels

The parcel comprises enclosed cricket pitch off Chestnut Avenue.

# Is the parcel fully developed?

Yes ☐ No 🗹

If Yes the parcel does not progress to Stage 2



# Stage 2 Assessment – National Planning Policy Framework paragraph 80: Green Belt Purposes

Purpose One
Well Contained ☐ Partially Contained ☐ Not Contained ☐
Purpose Two
Essential Gap ☑ Essential Gap (part) ☐ Narrow Gap ☐ Wide Gap ☐ Not applicable ☐
Purpose Three
Countryside Use ☑ Non Countryside Use ☐ Mixed ☐
Purpose Four
Setting □ Part Setting □ No Setting ☑

Is the parcel removed from the study following the stage 2 assessment?

Yes ☑ No □

# **Conclusion:**

The parcel was discarded at stage 2 as it forms part of the Essential Gap between Crosby and Little Crosby Village.

Parcel Number:	S077
Location Description:	Rear of Holy Family School, Thornton
Ward:	Manor
Parish:	N/A
Size (ha):	16.41

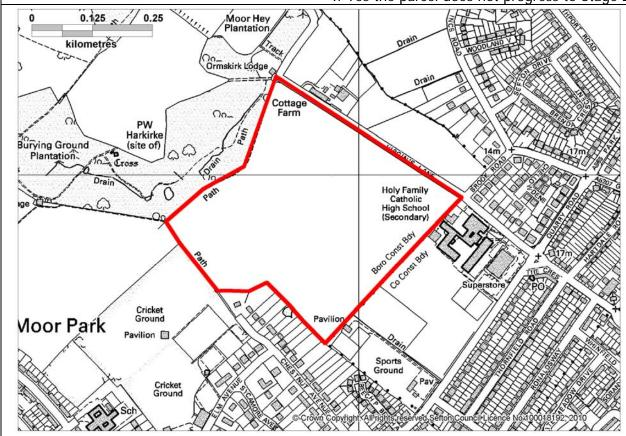
The parcel comprises agricultural land between Crosby Hall and Thornton. It abuts the built-up area of Thornton to the east. Virgins Lane, Crosby Hall and built edge of Thornton form the boundary of the parcel.

# Is the parcel fully developed?

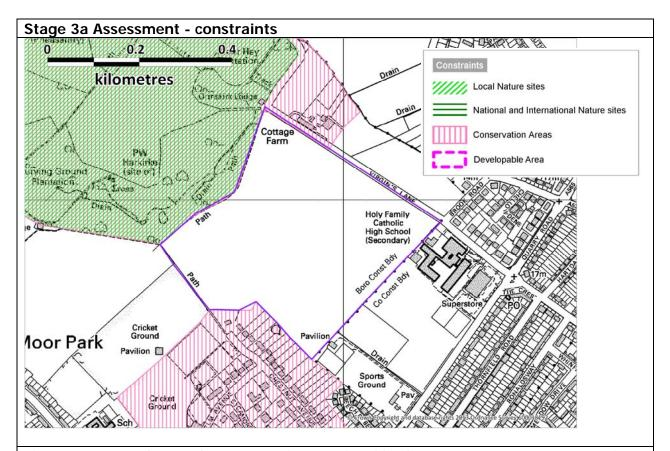
Yes 🗆 No 🗹

Yes **□ No** 

If Yes the parcel does not progress to Stage 2



# Stage 2 Assessment – National Planning Policy Framework paragraph 80: Green Belt Purposes Purpose One Well Contained □ Partially Contained ☑ Not Contained □ Purpose Two Essential Gap □ Essential Gap (part) ☑ Narrow Gap □ Wide Gap □ Not applicable □ Purpose Three Countryside Use ☑ Non Countryside Use □ Mixed □ Purpose Four Setting ☑ Part Setting □ No Setting □ Is the parcel removed from the study following the stage 2 assessment?



The area contains 'best and most versatile' agricultural land. It is part of an important regular winter feeding area for pink-footed geese, a protected species. The parcel is located between the Moor Park and Crosby Hall Conservation Areas.

Is the parcel removed from the study following the stage 3a assessment?

Yes⊠	No□
------	-----

# Stage 3b Assessment - accessibility

N/A

# Stage 4 Assessment

N/A

# **Conclusion:**

Development should not be permitted in this area. Not only would it have an adverse impact on the setting of the adjacent Conservation Areas, but the area is also part of an important winter feeding area for pink-footed geese, a protected species. In addition, the Moor Lane / Virgin's Lane junction is above capacity and could not cope with the traffic generated by any development in this location.

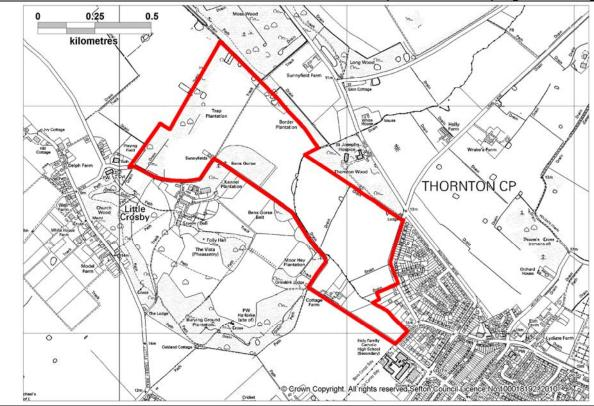
Parcel Number:	S078
Location Description:	Land east of Back Lane and Virgins Lane,
-	Little Crosby
Ward:	Manor
Parish:	Thornton
Size (ha):	50.56

The parcel comprises agricultural land on the north west edge of Thornton. Virgins Lane, Ince Road, Moss Wood, Back Lane and a drain between Crosby Hall and Moss Wood form the boundary of the parcel. Separate from neighbouring parcel S061 to ensure manageable sized parcel.

# Is the parcel fully developed?

Yes ☐ No ☑

If Yes the parcel does not progress to Stage 2

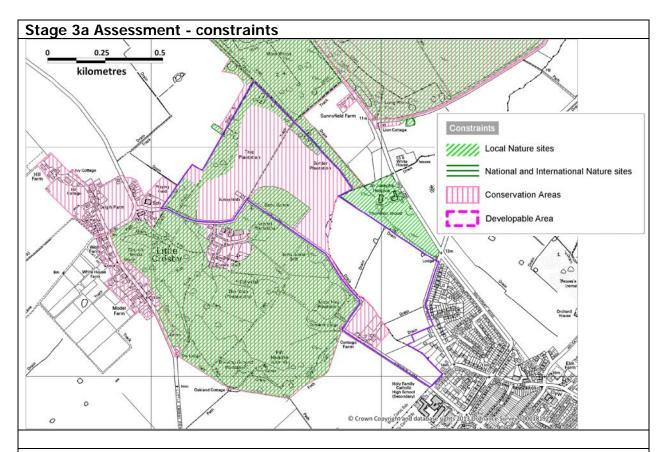


Stage 2 Assessment - National Planning Policy Framework paragraph 80: Green

Belt Purposes
Purpose One
Well Contained □ Partially Contained ☑ Not Contained □
Purpose Two
Essential Gap ☐ Essential Gap (part) ☑ Narrow Gap ☐ Wide Gap ☐ Not applicable ☐
Purpose Three
Countryside Use ☑ Non Countryside Use ☐ Mixed ☐
Purpose Four
Setting ☑ Part Setting ☐ No Setting ☐

Is the parcel removed from the study following the stage 2 assessment?

Yes **□ No** 



The area contains best and most versatile agricultural land. It is part of an important regular winter feeding area for pink-footed geese, a protected species. The parcel is located between the Moor Park and Crosby Hall Conservation Areas, which extends into the parcel. It also contains areas designated as Local Wildlife Sites.

Is the parcel removed from the study following the stage 3a assessment?

Yes ☑ No□

# Stage 3b Assessment - accessibility

N/A

# Stage 4 Assessment

N/A

## Conclusion:

Development should not be permitted on this parcel because it would harm the setting of the Crosby Hall Conservation Area and the area is part of an important wintering area for pink-footed geese, a protected species. In addition, the highway network could not cope with the traffic generated by this development, as the Virgin's Lane / Moor Lane junction is already over capacity.

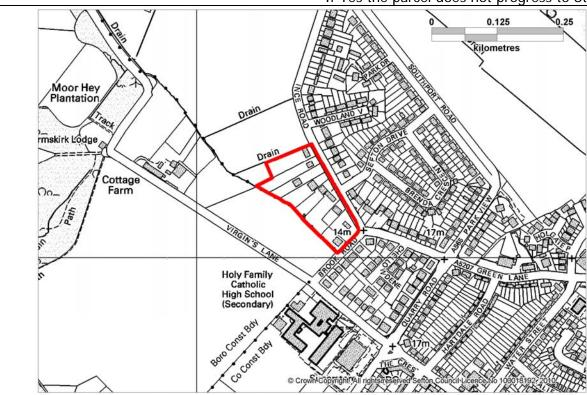
Parcel Number:	S079
Location Description:	Residential development on Ince Lane
Ward:	Manor
Parish:	Thornton
Size (ha):	1.81

The parcel comprises low density housing at the north of the junction of Brook and Ince Roads. It abuts the built-up area of Crosby. It has a separate character and use from parcel S078, which is open agricultural land.

# Is the parcel fully developed?

Yes ☑ No □

If Yes the parcel does not progress to Stage 2



# Stage 2 Assessment – National Planning Policy Framework paragraph 80: Green Belt Purposes

N/A

Stage 3a Assessment - constraints

N/A

Stage 3b Assessment - accessibility

N/A

Stage 4 Assessment

N/A

Conclusion:

The parcel was discarded at Stage 1 as it is already fully developed.

Parcel Number:	S080
Location Description:	Thornton Wood & Moss Wood, Thornton
Ward:	Ravenmeols and Manor
Parish:	Ince Blundell and Thornton
Size (ha):	24.05

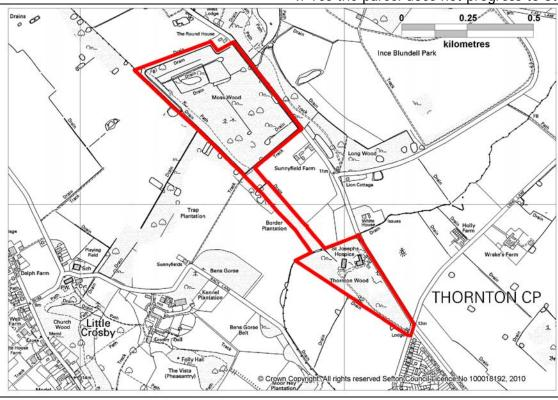
Stage 1 Assessment – identification of parcels

The parcel comprises of wooded area northeast of Little Crosby Village. It does not abut any built-up area. Boundary created by tree line area of Moss Wood.

# Is the parcel fully developed?

Yes **□ No** 

If Yes the parcel does not progress to Stage 2



Stage 2 Assessment – National Planning Policy Framework paragraph 80: Green
Belt Purposes
Purpose One
Well Contained ☐ Partially Contained ☐ Not Contained ☐
Purpose Two
Essential Gap ☐ Essential Gap (part) ☐ Narrow Gap ☑ Wide Gap ☐ Not applicable ☐
Purpose Three
Countryside Use ☑ Non Countryside Use ☐ Mixed ☐
Purpose Four
Setting □ Part Setting □ No Setting ☑
La Maria and a constant of forms the saturate fall and a state of the saturate
Is the parcel removed from the study following the stage 2 assessment?
Yes ☑ No □
Stage 3a Assessment - constraints
N/A

Stage 3b Assessment - accessibility
N/A
Stage 4 Assessment – N/A as discarded at stage 2
Gross developable area (ha):
0
Net developable area (ha):
0
Preferred main use:
N/A
Notional capacity:
N/A
Settlement to which capacity allocated:
N/A
Conclusion:
The parcel was discarded at Stage 2 as it is not contained by any urban area.

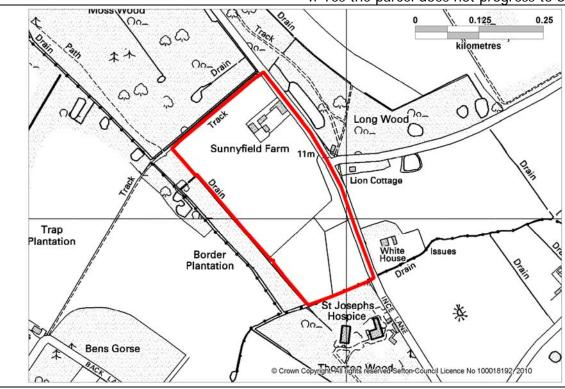
Parcel Number:	S081
Location Description:	Sunnyfield Farm, Thornton
Ward:	Ravenmeols
Parish:	Ince Blundell
Size (ha):	8.55

The parcel comprises farmland next to Moss Wood. It does not abut any built-up area. Moss Wood and Ince Lane form the boundary of the parcel.

# Is the parcel fully developed?

Yes ☐ No 🗹

If Yes the parcel does not progress to Stage 2



© Crown CopyTohiCATT Tohis reserved Setton-Council Licence No 100018192/2010
Stage 2 Assessment – National Planning Policy Framework paragraph 80: Green
Belt Purposes
Purpose One
Well Contained ☐ Partially Contained ☐ Not Contained ☐
Purpose Two
Essential Gap ☐ Essential Gap (part) ☐ Narrow Gap ☑ Wide Gap ☐ Not applicable ☐
Purpose Three
Countryside Use ☑ Non Countryside Use ☐ Mixed ☐
Purpose Four
Setting □ Part Setting □ No Setting ☑
Is the parcel removed from the study following the stage 2 assessment?
Yes ☑ No □
Stage 3a Assessment - N/A
Stage 3b Assessment – N/A
Stage 4 Assessment – N/A
Conclusion:

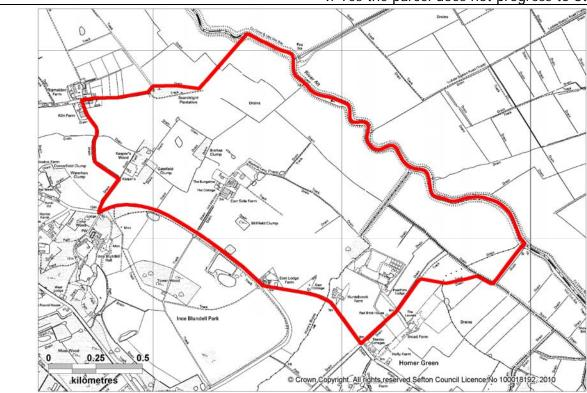
The parcel was discarded at stage 2 as it is not contained by any urban area.

S083
Land to east of Ince Blundell Park
Ravenmeols and Manor
Ince Blundell and Thornton
180.54

Parcel comprises agricultural land to the north east of Ince Blundell Hall. Park Wall Road, East and Broad Lanes, River Alt and Carr House Lane form the boundary of the parcel. Separate from neighbouring parcels (S060 and S085) to ensure manageable sized parcels.

# Is the parcel fully developed?

Yes **□ No** If Yes the parcel does not progress to Stage 2



# Stage 2 Assessment - National Planning Policy Framework paragraph 80: Green

orage 2 733c33mcm - Mationar Flamming Folloy Framework paragraph 60. Green
Belt Purposes
Purpose One
Well Contained ☐ Partially Contained ☐ Not Contained ☐
Purpose Two
Essential Gap ☐ Essential Gap (part) ☐ Narrow Gap ☐ Wide Gap ☑ Not applicable ☐
Purpose Three
Countryside Use ☑ Non Countryside Use ☐ Mixed ☐
Purpose Four
Setting □ Part Setting ☑ No Setting □
Is the parcel removed from the study following the stage 2 assessment?
Yes ☑ No □

Stage 3a Assessment - constraints
N/A
Stage 3b Assessment - accessibility
N/A
Stage 4 Assessment – N/A
Gross developable area (ha): 0
Net developable area (ha): 0
Preferred main use: N/A
Notional capacity: N/A
Settlement to which capacity allocated: N/A
Conclusion:

The parcel was discarded at Stage 2 as it is not contained by any urban area.

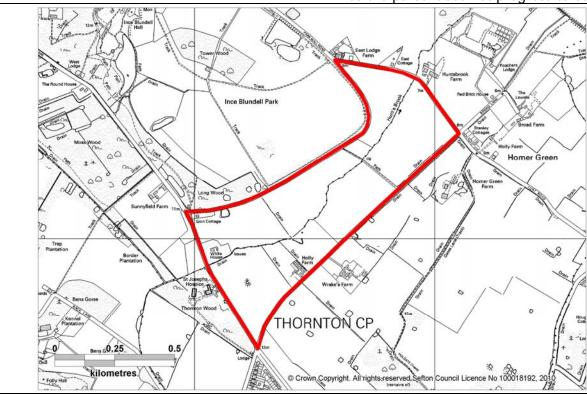
S084
Land to south of Ince Blundell Park
Ravenmeols and Manor
Ince Blundell and Thornton
46.04

The parcel comprises open agricultural land to the south of Ince Blundell Hall. It does not abut any built-up area. Long Lane, East Lane, Park Wall Road and Ince Lane form the boundary of the parcel. Separate from neighbouring parcels (S086 and S083) to ensure manageable sized

# Is the parcel fully developed?

Yes **☐ No ☑** 

If Yes the parcel does not progress to Stage 2



Stage 2 Assessment – National Planning Policy Framework paragraph 80: Green
Belt Purposes
Purpose One
Well Contained ☐ Partially Contained ☐ Not Contained ☐
Purpose Two
Essential Gap ☐ Essential Gap (part) ☐ Narrow Gap ☐ Wide Gap ☑ Not applicable ☐
Purpose Three
Countryside Use ☑ Non Countryside Use ☐ Mixed ☐
Purpose Four
Setting ☑ Part Setting ☐ No Setting ☐
Is the parcel removed from the study following the stage 2 assessment?
Yes ☑ No □

Stage 3a Assessment - constraints

N/A

Stage 3b Assessment - accessibility

N/A

Stage 4 Assessment - N/A

Gross developable area (ha): 0

Net developable area (ha): 0

Preferred main use: N/A

Notional capacity: N/A

Settlement to which capacity allocated: N/A

Conclusion:

The parcel was discarded at Stage 2 as it is not contained by any urban area.

S085
Agricultural land north and east of
Homer Green
Manor and Park
Thornton and Sefton
64.81

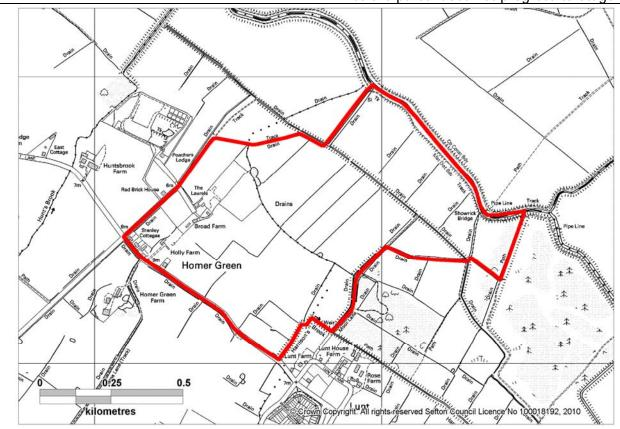
The parcel comprises open agricultural land on the northwest edge of Lunt Village. Lunt Road, Moor Lane, the River Alt and Broad Lane (including track) create the boundary of the parcel. Separate from neighbouring parcels (S083 and S099) to ensure manageable sized parcels.

# Is the parcel fully developed?

Yes ☐ No 🗹

Yes **□ No** 

If Yes the parcel does not progress to Stage 2



Stage 2 Assessment – National Planning Policy Framework paragraph 80: Green Belt Purposes

Purpose One

Well Contained □ Partially Contained ☑ Not Contained □

Purpose Two

Essential Gap □ Essential Gap (part) □ Narrow Gap ☑ Wide Gap □ Not applicable □

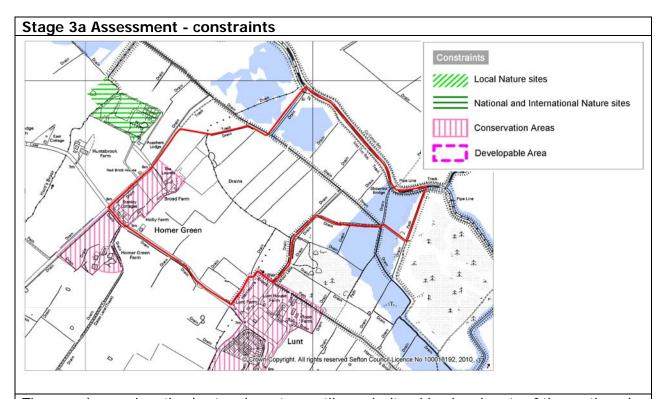
Purpose Three

Countryside Use ☑ Non Countryside Use □ Mixed □

Purpose Four

Setting □ Part Setting □ No Setting ☑

Is the parcel removed from the study following the stage 2 assessment?



The parcel comprises the 'best and most versatile' agricultural land and parts of the north and east have areas classed as flood zone 3. Neither settlement is a suitable location for further development due to their size and character (they are washed over by the 'Green Belt') and the lack of services and facilities.

Is the parcel removed from the study following the stage 3a assessment?	
	Yes 🗹 No 🖵
Stage 3b Assessment - accessibility	
Is the parcel adjacent to or contain a primary route network road?	
	Yes 🗆 No 🗹
Is the parcel within 800m of a rail station?	
	Yes 🗆 No 🗹
Is the parcel within 400m of a frequent bus route?	
	Yes <b>□ No </b>
Is the parcel adjacent to or contain a cycle route or public right of way?	
	Yes ☑ No □
Is the parcel within 5km of an employment area?	
	Yes ☑ No 🗆
Is the parcel within 600m of a primary school?	
	Yes ☐ No ☑
Is the parcel within 1km of a GP/Health Centre?	
	Yes <b>□ No </b>
Is the parcel within 800m of a local centre?	
	Yes <b>□ No </b>
Is the parcel within 800m of a leisure centre?	
	Yes <b>□ No </b>
Is the parcel within 1km of an accessible open space?	
	Yes ☑ No □

Stage 4 Assessmen	Stage	4	Assessment
-------------------	-------	---	------------

N/A

# **Conclusion:**

The parcel is not suitable for development. Any development would represent urban sprawl and have a detrimental impact on the openness of the Green Belt, as well as harming the setting on the Homer Green and Lunt Conservation Areas.

Parcel Number:	S086			
Location Description:	Land between Southport Old Road and			
	the Thornton – Switch Island link road			
Size (ha):	3.24			
0. 4.4				
Stage 1 Assessment – identification of par	cels			
Is the parcel fully developed?				
is the parcer fully developed:	Yes □ No □			
	If Yes the parcel does not progress to Stage 2			
O 0.125 O.25  Kilometres  THORNT  Drain  Drain  Holy Family Catholic High School	3 <sub>10</sub>			
Stage 2 Assessment – Planning Policy Guidance (PPG) Note 2, Green Belt Purposes				
Purpose One	auto (i i e) itata 2, aradii Bait i di pasas			
Well Contained   Partially Contained   Not Contained   □				
Purpose Two				
Essential Gap   Essential Gap (part)   Narrow Gap   Wide Gap   Not applicable    Part   The second of the second o				
Purpose Three	lived D			
Countryside Use ☑ Non Countryside Use ☑ N Purpose Four	iixeu 🔟			
Setting □ Part Setting □ No Setting ☑				
Setting a Fart Setting a No Setting E				
Is the parcel removed from the study follo	owing the stage 2 assessment?  Yes □ No ☑			
Stage 3a Assessment constraints				
Stage 3a Assessment - constraints The parcel contains 'best and most versatile' ag	ricultural land but is otherwise unconstrained			
paresi contanto post ana most versatile ag				
Is the parcel removed from the study following the stage 3a assessment?				
	Yes ☐ No 🗹			

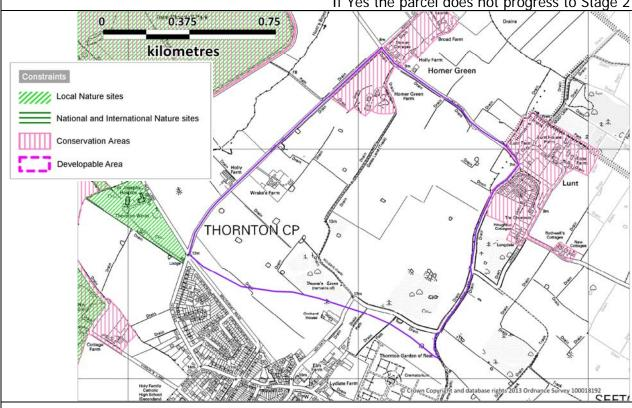
Stage 3b Assessment				
Accessibility				
Is the parcel adjacent to or contain a primary route network road?	Yes <b>☑</b> No □			
Is the parcel within 800m of a rail station?	Yes □ No ☑			
Is the parcel within 400m of a frequent bus route?	Yes <b>⊠</b> No □			
Is the parcel adjacent to or contain a cycle route or public right of way?	Yes □ No □			
Is the parcel within 5km of an employment area?	Yes <b>☑</b> No <b>□</b>			
Is the parcel within 600m of a primary school?	Yes □ No □			
Is the parcel within 1km of a GP/Health Centre?	Yes <b>☑</b> No □			
Is the parcel within 800m of a local centre?	Yes □ No ☑			
Is the parcel within 800m of a leisure centre?	Yes □ No Ø			
Is the parcel within 1km of an accessible open space?	Yes □ No □			
Stage 4 Assessment				
Developable area: 3.24				
Potential uses: Housing				
Notional capacity: 85				
Settlement to which capacity allocated: Crosby				
Conclusion:				
The site is free from constraints apart from containing 'best and most versatile' agricultural land. It will have clear and well-defined boundaries once the Thornton-Switch Island road link is built.				

Parcel Number:	S087	
Location Description:	Land south of Homer Green and Lunt	
	bounded by Long Lane, Lunt Road, Back	
	Lane, Holgate and the Thornton – Switch	
	Island link road	
Ward:	Manor	
Parish:	Thornton	
Size (ha):	102.1	

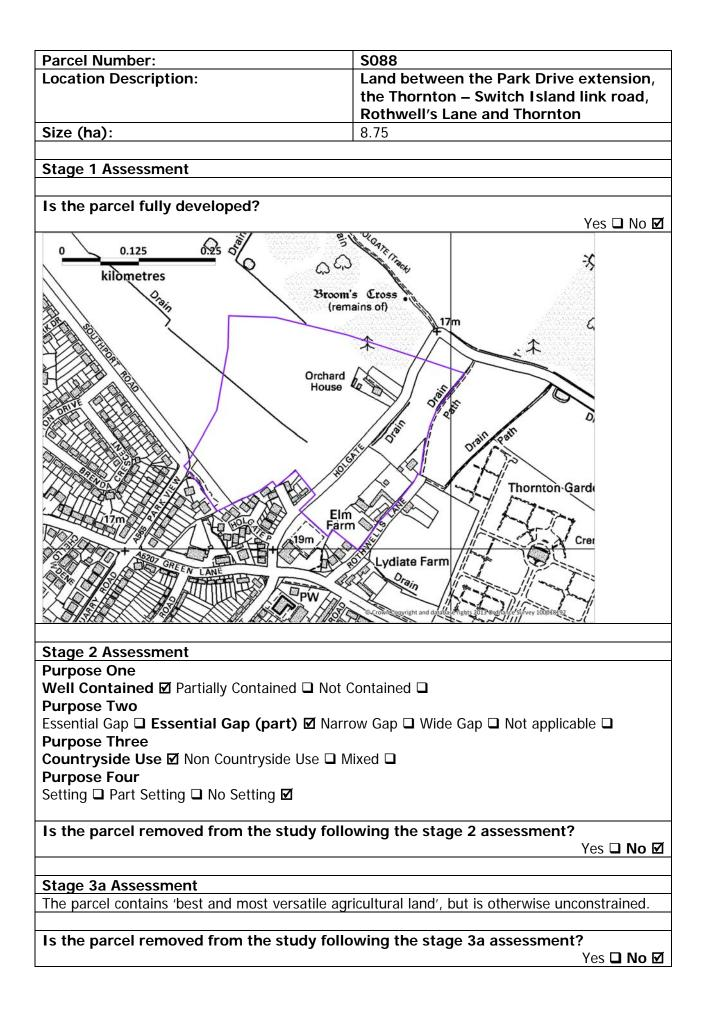
Large parcel comprising open agricultural land to the west of Lunt Village. It abuts the built-up area of Thornton to the south. Lunt Road, Long Lane, Back Lane and Southport Road form the boundary of the parcel. Separate from neighbouring parcels (S084 and S085) to ensure manageable sized parcels.

# Is the parcel fully developed?

Yes  $\square$  No  $\square$  If Yes the parcel does not progress to Stage 2



Stage 2 Assessment – National Planning Policy Framework paragraph 80: Green
Belt Purposes
Purpose One
Well Contained ☐ Partially Contained ☐ Not Contained ☐
Purpose Two
Essential Gap ☑ Essential Gap (part) ☐ Narrow Gap ☐ Wide Gap ☐ Not applicable ☐
Purpose Three
Countryside Use ☑ Non Countryside Use ☐ Mixed ☐
Purpose Four
Setting □ Part Setting ☑ No Setting □
Is the parcel removed from the study following the stage 2 assessment?
Yes⊠ No□
Stage 3a Assessment - constraints
N/A
Stage 3b Assessment - accessibility
N/A
Stage 4 Assessment
N/A
Conclusion:
Development should not be permitted in this parcel as it is not adjacent to an urban
area.



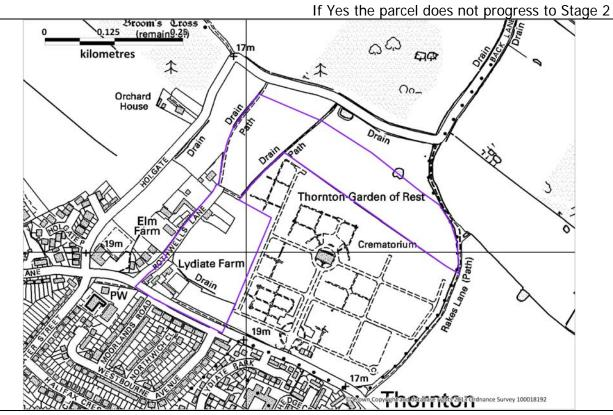
Stage 3b Assessment	
Accessibility	
Is the parcel adjacent to or contain a primary route network road?	
	Yes ☑ No □
Is the parcel within 800m of a rail station?	
	Yes 🗆 No 🗹
Is the parcel within 400m of a frequent bus route?	
	Yes ☑ No ☐
Is the parcel adjacent to or contain a cycle route or public right of way?	
	Yes ☐ No ☐
Is the parcel within 5km of an employment area?	
To this particular shall sha	Yes <b>☑</b> No <b>□</b>
Is the parcel within 600m of a primary school?	100 2 110 2
13 the pareer within occin or a primary school.	Yes <b>☑</b> No <b>□</b>
Is the parcel within 1km of a GP/Health Centre?	103 🗷 110 🗷
13 the parcer within 1km of a of / fleath centre:	Yes <b>☑</b> No <b>□</b>
Is the parcel within 800m of a local centre?	163 🖭 110 🗖
is the parcer within 600m or a local centre?	Vac D Na <b>7</b>
Le the moved within 000m of a lainum control	Yes ☐ No 🗹
Is the parcel within 800m of a leisure centre?	Vaa D Na <b>7</b>
La the manual culting them of an accessibility and a second	Yes ☐ No 🗹
Is the parcel within 1km of an accessibility open space?	V D N- D
	Yes ☐ No ☐
Stage 4 Assessment	
Developable area: 8.7	
Potential uses: Housing	
N. I. J. O.O.	
Notional capacity: 240	
Settlement to which capacity allocated: Crosby	
Conclusion:	
The site is free from constraints apart from containing 'best and most versatile'	
agricultural land. It will be well-enclosed once the Thornton - Switch Isl	and link
road is built.	

Parcel Number:	S089
Location Description:	Land between Rothwells Lane and
	Thornton Cemetery
Ward:	Manor
Parish:	Thornton
Size (ha):	8.0

The parcel comprises buildings and associated land around Elm Farm. It abuts the built-up area of Thornton. Holgate (track), Green Lane, Thornton Cemetery and Rakes Lane Path form the boundary of the parcel. Separate from neighbouring parcel S090, which is in use as a crematorium.

# Is the parcel fully developed?

Yes **□ No** 



Stage 2 Assessment – National Planning Policy Framework paragraph 80: Green
Belt Purposes
Purpose One
Well Contained ☐ Partially Contained ☐ Not Contained ☐
Purpose Two
Essential Gap □ Essential Gap (part) ☑ Narrow Gap □ Wide Gap □ Not applicable □
Purpose Three
Countryside Use ☑ Non Countryside Use ☐ Mixed ☐
Purpose Four
Setting □ Part Setting □ No Setting ☑
Is the parcel removed from the study following the stage 2 assessment?

Stage 3a Assessment - constraints
The parcel contains 'best and most versatile' agricultural land. It is held for an extension to the cemetery and is therefore not suitable for development.
Is the parcel removed from the study following the stage 3a assessment?
Yes ☑ No□
Stage 3b Assessment - accessibility
N/A
Stage 4 Assessment
N/A
Conclusion:

The area would be suitable for development, but is subject to a restrictive covenant limiting the use of the land to that of a cemetery extension.

Parcel Number:	S090
Location Description:	Thornton Cemetery
Ward:	Manor
Parish:	Thornton
Size (ha):	10.63

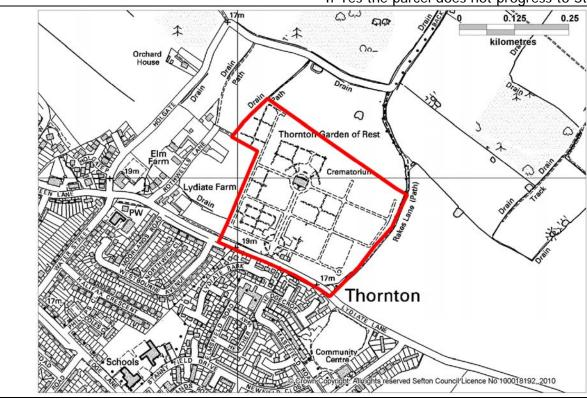
The parcel comprises the Thornton Crematorium. It abuts the built-up area of Thornton to the south. Lydiate Lane and Rakes Lane Path from part of the boundary of the parcel.

### Is the parcel fully developed?

Yes **☐ No ☑** 

Yes ☑ No □

If Yes the parcel does not progress to Stage 2



# Stage 2 Assessment - National Planning Policy Framework paragraph 80: Green

Belt Purposes
Purpose One
Well Contained ☑ Partially Contained ☐ Not Contained ☐
Purpose Two
Essential Gap ☑ Essential Gap (part) ☐ Narrow Gap ☐ Wide Gap ☐ Not applicable ☐
Purpose Three
Countryside Use ☑ Non Countryside Use ☐ Mixed ☐
Purpose Four
Setting □ Part Setting □ No Setting ☑
Is the parcel removed from the study following the stage 2 assessment?

Stage 3a Assessment - constraints

N/A

Stage 3b Assessment - accessibility

N/A

Stage 4 Assessment – N/A

Gross developable area (ha): 0

Net developable area (ha): 0

Preferred main use: N/A
Notional capacity: N/A

Settlement to which capacity allocated: N/A

#### Conclusion:

The parcel was discarded at Stage 2 as it forms part of an Essential Gap between Thornton and Lunt Village.

Parcel Number:	S091
Location Description:	Land between Lunt & Sefton Villages and
·	the Thornton – Switch Island link road
Size (ha):	73.7
Stage 1 Assessment	
Stage 1 Assessment  O 0.25	
Is the parcel fully developed?	Yes □ No ☑
Stage 2 Assessment	
Purpose One	
Well Contained ☐ Partially Contained ☐ Not Cor	ntained 🗹
Purpose Two	
Essential Gap ☑ Essential Gap (part) ☐ Narrow Gap ☐ Wide Gap ☐ Not applicable ☐	
Purpose Three	
Countryside Use ☑ Non Countryside Use ☐ Mixed ☐	
Purpose Four	
Setting □ Part Setting ☑ No Setting □	
Letter proved provened 6	464
Is the parcel removed from the study following	•
Chara 2a Assassment NI/A	Yes <b>⊠</b> No □
Stage 3a Assessment – N/A	
Stage 3b Assessment – N/A	
Stage 4 Assessment – N/A	
Conclusion:	
Development should not be permitted in this area as it needs to be kept open to stop Thornton, Netherton, Homer Green and Sefton village from merging, and	
•	
would reduce the gap between these settl	ements and Magnuii.

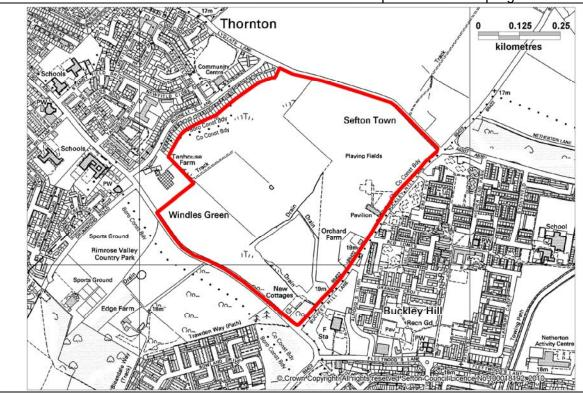
Parcel Number:	S092
Location Description:	Agricultural land bounded by Lydiate
	Lane & Edge Lane, between Netherton &
	Thornton
Ward:	Manor
Parish:	Sefton
Size (ha):	38.11

The parcel comprises open agricultural land between Crosby and Litherland. It abuts the built-up areas of Thornton and Netherton. Edge Lane, Runnells Lane, Lydiate Lane and Buckley Hill Lane form the boundary of the parcel.

### Is the parcel fully developed?

Yes ☐ No ☑

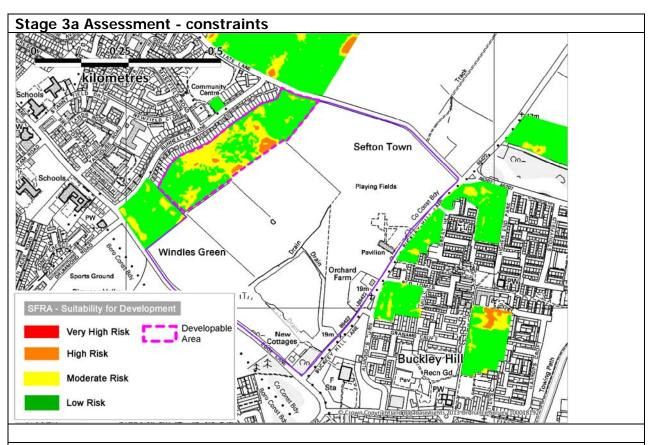
If Yes the parcel does not progress to Stage 2



Stage 2 Assessment – National Planning Policy Framework paragraph 80: Green
Belt Purposes
Purpose One
Well Contained ☑ Partially Contained ☐ Not Contained ☐
Purpose Two
Essential Gap ☐ Essential Gap (part) ☑ Narrow Gap ☐ Wide Gap ☐ Not applicable ☐
Purpose Three
Countryside Use ☑ Non Countryside Use ☐ Mixed ☐
Purpose Four

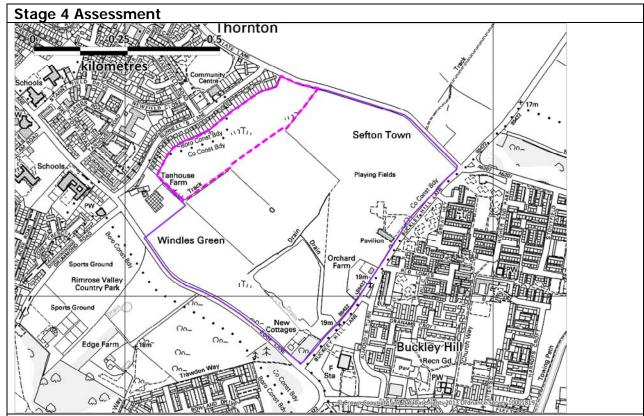
Setting □ Part Setting □ No Setting ☑

Is the parcel removed from the study following the stage 2 assessment?



The area contains 'best and most versatile' agricultural land. Although the whole of the site is in Flood Zone 1, it does contain areas at high and medium risk of flooding.

Stage 3b Assessment - accessibility	
Is the parcel adjacent to or contain a primary route network road?	
	Yes 🗹 No 🗅
Is the parcel within 800m of a rail station?	
	Yes 🗆 No 🗹
Is the parcel within 400m of a frequent bus route?	
	Yes 🗹 No 🗅
Is the parcel adjacent to or contain a cycle route or public right of way?	
	Yes 🗹 No 🗅
Is the parcel within 5km of an employment area?	
	Yes 🗹 No 🗅
Is the parcel within 600m of a primary school?	
	Yes ☑ No 🗆
Is the parcel within 1km of a GP/Health Centre?	
	Yes 🗹 No 🗅
Is the parcel within 800m of a local centre?	
	Yes 🛭 No 🗹
Is the parcel within 800m of a leisure centre?	
	Yes ☑ No 🗆
Is the parcel within 1km of an accessibility open space?	
	Yes ☑ No □



Gross developable area (ha): 5.2

Preferred main use: Housing

Notional capacity: 137

Settlement to which capacity allocated: Crosby

#### **Conclusion:**

Development would only be acceptable in the field adjacent to the houses fronting Runnells Lane so as not to narrow the gap between Thornton and Netherton.

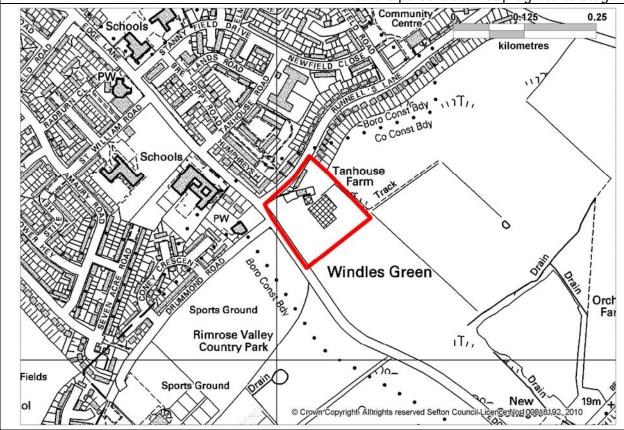
S093
Rushton's Nursery, Runnells Lane,
Thornton
Manor
Sefton
1.76

The parcel comprises a nursery with associated buildings. It abuts the built-up area of Thornton. Part of the boundary of the site is created by Runnells Lane and Edge Lane.

## Is the parcel fully developed?

Yes **□ No** 

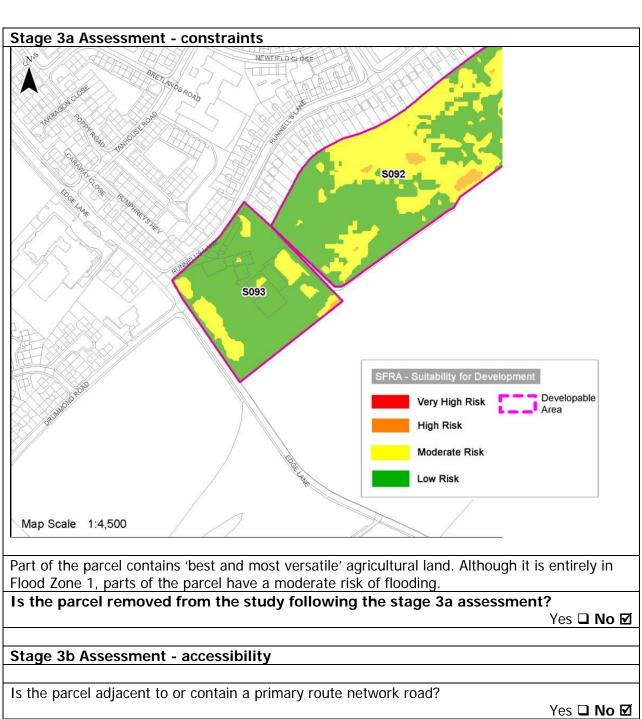
If Yes the parcel does not progress to Stage 2



# Stage 2 Assessment - National Planning Policy Framework paragraph 80: Green

Belt Purposes
Purpose One
Well Contained ☐ Partially Contained ☐ Not Contained ☐
Purpose Two
Essential Gap □ Essential Gap (part) ☑ Narrow Gap □ Wide Gap □ Not applicable □
Purpose Three
Countryside Use ☑ Non Countryside Use ☐ Mixed ☐
Purpose Four
Setting □ Part Setting □ No Setting ☑

Is the parcel removed from the study following the stage 2 assessment?



Stage 3b Assessment - accessibility

Is the parcel adjacent to or contain a primary route network road?

Is the parcel within 800m of a rail station?

Is the parcel within 400m of a frequent bus route?

Is the parcel adjacent to or contain a cycle route or public right of way?

Is the parcel within 5km of an employment area?

Is the parcel within 600m of a primary school?

Is the parcel within 1km of a GP/Health Centre?

Yes ☑ No ☑

Is the parcel within 1km of a GP/Health Centre?

Is the parcel within 800m of a local centre?
Yes □ No ☑
Is the parcel within 800m of a leisure centre?
Yes □ No ☑
Is the parcel within 1km of an accessibility open space?
Yes ☑ No □
Stage 4 Assessment
Gross developable area (ha): 1.76
Preferred main use: Housing
Notional capacity: 46
Settlement to which capacity allocated: Crosby
Conclusion:
The parcel could be developed with a minimum impact on the openness of the Green Belt despite the narrowness of the gap between Thornton and Netherton as it already contains a mix of permanent and temporary buildings associated with the nursery.

Parcel Number:	S094
Location Description:	Rimrose Valley
Ward:	St Oswald and Ford
Parish:	N/a
Size (ha):	144.07

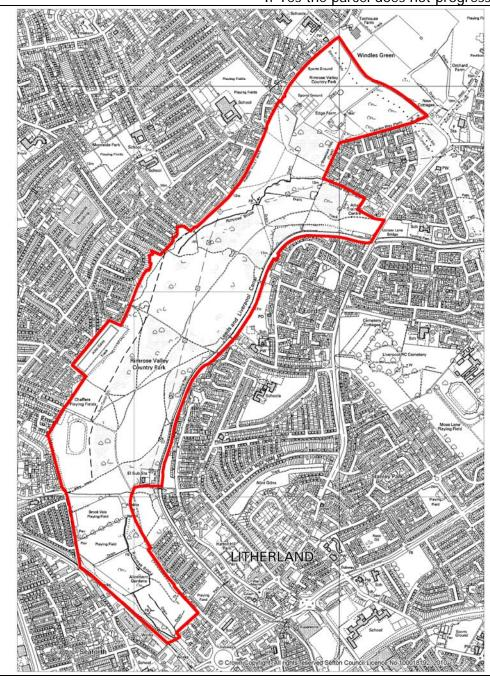
Stage 1 Assessment – identification of parcels

The parcel comprises the Rimrose Valley Park. Parcel is wedged between Crosby and Litherland between Cullen Drive in the south to Edge Lane in the north. Different in character from adjacent parcel S092.

# Is the parcel fully developed?

Yes **□ No** 

If Yes the parcel does not progress to Stage 2

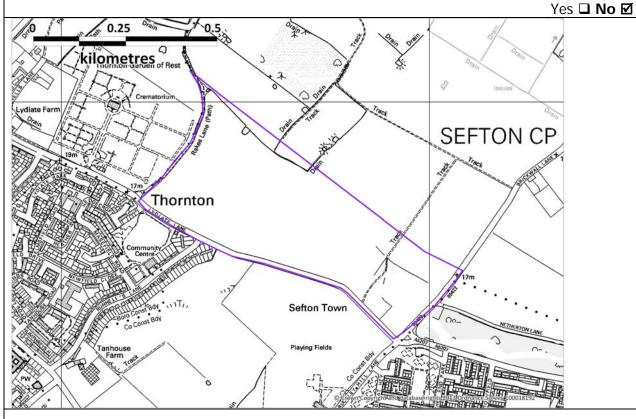


Stage 2 Assessment – National Planning Policy Framework paragraph 80: Green
Belt Purposes
Purpose One
Well Contained ☑ Partially Contained ☐ Not Contained ☐
Purpose Two
Essential Gap ☑ Essential Gap (part) ☐ Narrow Gap ☐ Wide Gap ☐ Not applicable ☐
Purpose Three
Countryside Use ☑ Non Countryside Use ☐ Mixed ☐
Purpose Four
Setting □ Part Setting □ No Setting ☑
Is the parcel removed from the study following the stage 2 assessment?
Yes ☑ No □
Stage 3a Assessment - constraints
N/A
Stage 3b Assessment - accessibility
N/A
Stage 4 Assessment – N/A
Gross developable area (ha): 0
Net developable area (ha): 0
Preferred main use: N/A
Notional capacity: N/A
Settlement to which capacity allocated: N/A
Conclusion:
The parcel was discarded at Stage 2 as it forms an Essential Gap between Crosby
and Litherland.

Parcel Number:	S095
Location Description:	Land betweenThornton and Netherton,
	the Thornton – Switch Island link road
	and Lydiate Lane
Ward:	Manor and Park
Parish:	Sefton
Size (ha):	23.4
The state of the s	

Large parcel comprises open agricultural land betweenThornton and Netherton, between the Thornton – Switch Island link road and Lydiate Lane.

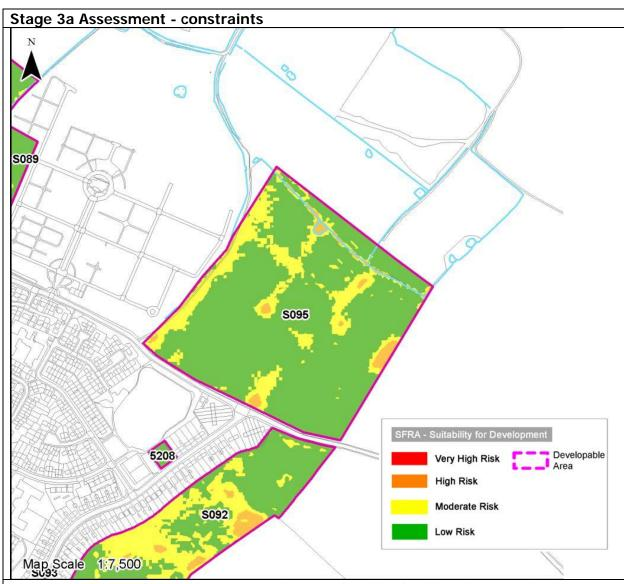
# Is the parcel fully developed?



# National Planning Policy Framework paragraph 80: Green

Stage 2 Assessment - National Flamming Folicy Framework paragraph 60. Green
Belt Purposes
Purpose One
Well Contained ☐ Partially Contained ☐ Not Contained ☐
Purpose Two
Essential Gap □ Essential Gap (part) ☑ Narrow Gap □ Wide Gap □ Not applicable □
Purpose Three
Countryside Use ☑ Non Countryside Use ☐ Mixed ☐
Purpose Four
Setting □ Part Setting □ No Setting ☑
In the parent removed from the study following the stone 2 sesses and 2

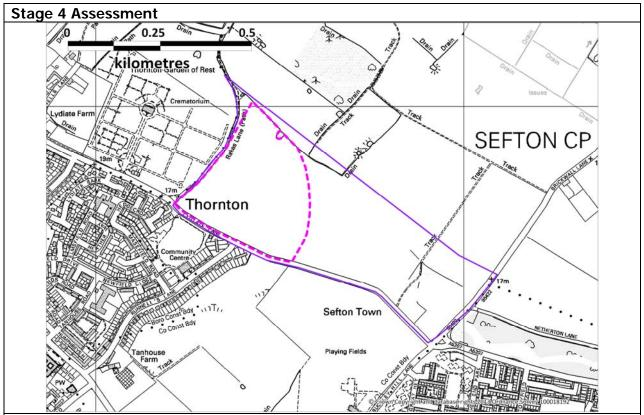
Is the parcel removed from the study following the stage 2 assessment?



The parcel contains 'best and most versatile' agricultural land. Although it is in Flood Zone 1, it contains areas of moderate and high risk flooding.

Is the parcel removed from the study following the stage 3a assessment?

Stage 3b Assessment - accessibility	
Is the parcel adjacent to or contain a primary route network road?	
	Yes ☑ No □
Is the parcel within 800m of a rail station?	
	Yes <b>□ No </b> ✓
Is the parcel within 400m of a frequent bus route?	
	Yes ☑ No 🗆
Is the parcel adjacent to or contain a cycle route or public right of way?	
	Yes ☑ No 🗆
Is the parcel within 5km of an employment area?	
	Yes ☑ No 🗆
Is the parcel within 600m of a primary school?	
	Yes ☑ No 🗆
Is the parcel within 1km of a GP/Health Centre?	
	Yes ☑ No 🗆
Is the parcel within 800m of a local centre?	
	Yes <b>□ No </b>
Is the parcel within 800m of a leisure centre?	
	Yes ☑ No 🗆
Is the parcel within 1km of an accessibility open space?	
	Yes ☑ No 🗆



Gross developable area (ha): 9.0

Preferred main use: Housing

**Notional capacity: 235** 

Settlement to which capacity allocated: Crosby

#### **Conclusion:**

Development would only be acceptable to 'round off' Thornton between Runnells Lane and northeast corner of Thornton Garden of Rest. The developable area contains 'best and most versatile' agricultural land and should only be considered if no other preferable sites are available.

Parcel Number:	S096
Location Description:	Community Woodland south of Lunt
	Village
Ward:	Park
Parish:	Sefton
Size (ha):	5.92

The parcel comprises a Community Woodland on the south edge of Lunt Village. Back Lane, Longdale Lane and Lunt Village form the boundary of this parcel.

# Is the parcel fully developed?

Yes **□ No** 

Yes ☑ No □

If Yes the parcel does not progress to Stage 2 10

Stage 2 Assessment – National Planning Policy Framework paragraph 80: Green
Belt Purposes
Purpose One
Well Contained □ Partially Contained ☑ Not Contained □
Purpose Two
Essential Gap ☑ Essential Gap (part) ☐ Narrow Gap ☐ Wide Gap ☐ Not applicable ☐
Purpose Three
Countryside Use ☑ Non Countryside Use ☐ Mixed ☐
Purpose Four
Setting ☑ Part Setting ☐ No Setting ☐
Is the parcel removed from the study following the stage 2 assessment?

Stage 3a Assessment - constraints
N/A

Stage 3b Assessment - accessibility

N/A

Stage 4 Assessment – N/A

Gross developable area (ha): 0

Net developable area (ha): 0

Preferred main use: N/A
Notional capacity: N/A

Settlement to which capacity allocated: N/A

Conclusion:

The parcel was discarded at Stage 2 as it is in an Essential Gap between Lunt Village and Thornton.

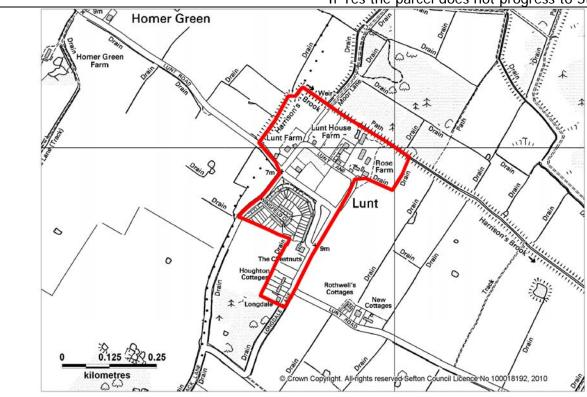
Parcel Number:	S097
<b>Location Description:</b>	Lunt Village
Ward:	Park
Parish:	Sefton
Size (ha):	10.74

Parcel comprises Lunt Village and adjacent built development. Borders defined by the built-up area.

## Is the parcel fully developed?

Yes ☑ No □

If Yes the parcel does not progress to Stage 2



# Stage 2 Assessment – National Planning Policy Framework paragraph 80: Green Belt Purposes

N/A

# Stage 3a Assessment - constraints

N/A

#### Stage 3b Assessment - accessibility

N/A

### Stage 4 Assessment - N/A

Gross developable area (ha): 0

Net developable area (ha): 0

Preferred main use: N/A

Notional capacity: N/A

Settlement to which capacity allocated: N/A

#### **Conclusion:**

The parcel was discarded at Stage 1 as it is already fully developed.

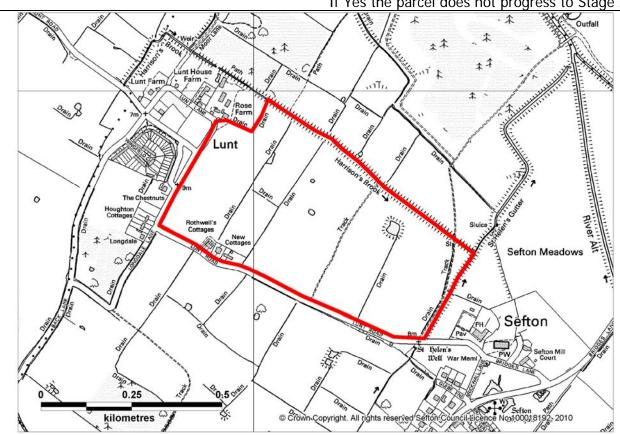
S098
Agricultural land east of Lunt Village
Park
Sefton
30.01

The parcel comprises open agricultural land on the eastern edge of Lunt Village. Harrison's Brook, St Helens Gutter, Lunt Road and Langdale Lane form the boundary of the parcel. Separate from neighbouring parcels (\$099 and \$95) to ensure manageable sized parcels.

## Is the parcel fully developed?

Yes  $\square$  No  $\square$  If Yes the parcel does not progress to Stage 2

Yes ☑ No □



Stage 2 Assessment – National Planning Policy Framework paragraph 80: Green
Belt Purposes
Purpose One
Well Contained □ Partially Contained ☑ Not Contained □
Purpose Two
Essential Gap ☑ Essential Gap (part) ☐ Narrow Gap ☐ Wide Gap ☐ Not applicable ☐
Purpose Three
Countryside Use ☑ Non Countryside Use ☐ Mixed ☐
Purpose Four
Setting ☑ Part Setting □ No Setting □
Is the parcel removed from the study following the stage 2 assessment?

Stage 3a Assessment - constraints
N/A
Stage 3b Assessment - accessibility
N/A
Stage 4 Assessment – N/A
Gross developable area (ha): 0
Net developable area (ha): 0
Preferred main use: N/A
Notional capacity: N/A
Settlement to which capacity allocated: N/A

# Conclusion:

The parcel was discarded at Stage 2 as it is part of an Essential Gap between Lunt and Sefton villages.

S099
Land to north of Harrison's Brook, Lunt
Park
Sefton
28.28

The parcel comprises open agricultural land to the north and east of Lunt Village. Separate from parcel S098 as this is a planned flood storage area

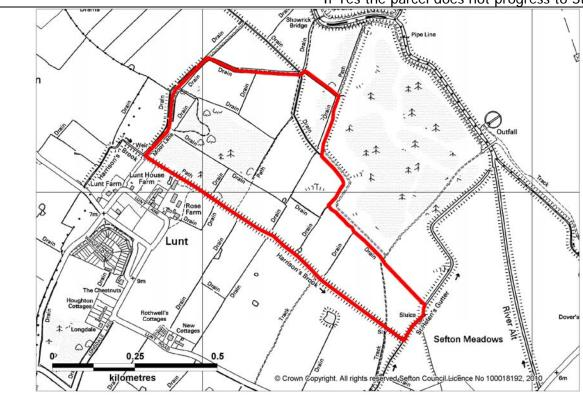
#### Is the parcel fully developed?

Stage 3a Assessment - constraints

This parcel has been identified as a flood storage area.

Yes 🗆 No 🗹

If Yes the parcel does not progress to Stage 2



Stage 2 Assessment – National Planning Policy Framework paragraph 80: Green Belt Purposes

Purpose One

Well Contained □ Partially Contained ☑ Not Contained □ Purpose Two

Essential Gap □ Essential Gap (part) ☑ Narrow Gap □ Wide Gap □ Not applicable □ Purpose Three

Countryside Use ☑ Non Countryside Use □ Mixed □ Purpose Four

Setting ☑ Part Setting □ No Setting □

Is the parcel removed from the study following the stage 2 assessment?

Yes □ No ☑

Is the parcel removed from the study following the stage 3a assessment?	
	Yes 🗹 No 🗅
Stage 3b Assessment - accessibility	
N/A	
Stage 4 Assessment – N/A	
Gross developable area (ha): 0	
Net developable area (ha): 0	
Preferred main use: N/A	
Notional capacity: N/A	
Settlement to which capacity allocated: N/A	
Conclusions:	
The parcel was discarded at Stage 3a as it has planning permission to be	e developed
for use as a flood storage area.	

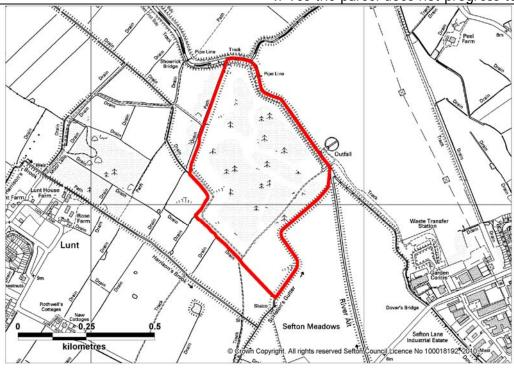
Parcel Number:	S100
Location Description:	Sefton Meadows south & west of River Alt
Ward:	Park
Parish:	Sefton
Size (ha):	25.2

Stage 1 Assessment – identification of parcels
The parcel comprises Community Woodland on higher ground north of Sefton Village. The north boundary of the parcel is formed by the River Alt.

# Is the parcel fully developed?

Yes **□ No** 

If Yes the parcel does not progress to Stage 2



Stage 2 Assessment – National Planning Policy Framework paragraph 80: Green
Belt Purposes
Purpose One
Well Contained ☐ Partially Contained ☐ Not Contained ☐
Purpose Two
Essential Gap  ☐ Essential Gap (part) ☐ Narrow Gap ☐ Wide Gap ☐ Not applicable ☐
Purpose Three
Countryside Use ☑ Non Countryside Use ☐ Mixed ☐
Purpose Four
Setting □ Part Setting □ No Setting ☑
Is the parcel removed from the study following the stage 2 assessment?
Yes ☑ No □
Stage 3a Assessment - N/A
Stage 3b Assessment – N/A
Stage 4 Assessment – N/A

## **Conclusion:**

The parcel was discarded at Stage 2 as it forms part of an Essential Gap between Maghull and Lunt.